
Comparative Market Analysis





308/69 King George Street Victoria Park WA 6100

Prepared on 9th February 2022

AndrewHuggins

Ray White Urban Springs

103 Great Eastern Highway RIVERVALE WA 6103

m: 0430 990 658

w: 08 9277 3555

andrew.huggins@raywhite.com



Your Property

308/69 King George Street Victoria Park WA 6100

 $1 \ensuremath{\triangleq} \qquad 1 \ensuremath{\triangleq} \qquad 1 \ensuremath{\triangleright} \qquad \qquad 54 m^2 \ensuremath{\square} \qquad \qquad 41 m^2 \ensuremath{\square}$





Your Property History

4 May, 2020 - Listed for rent at \$250 / week

2 Jul, 2019 - Listed for rent at \$245 / week

23 Jan, 2018 - Listed for rent at \$310 / week

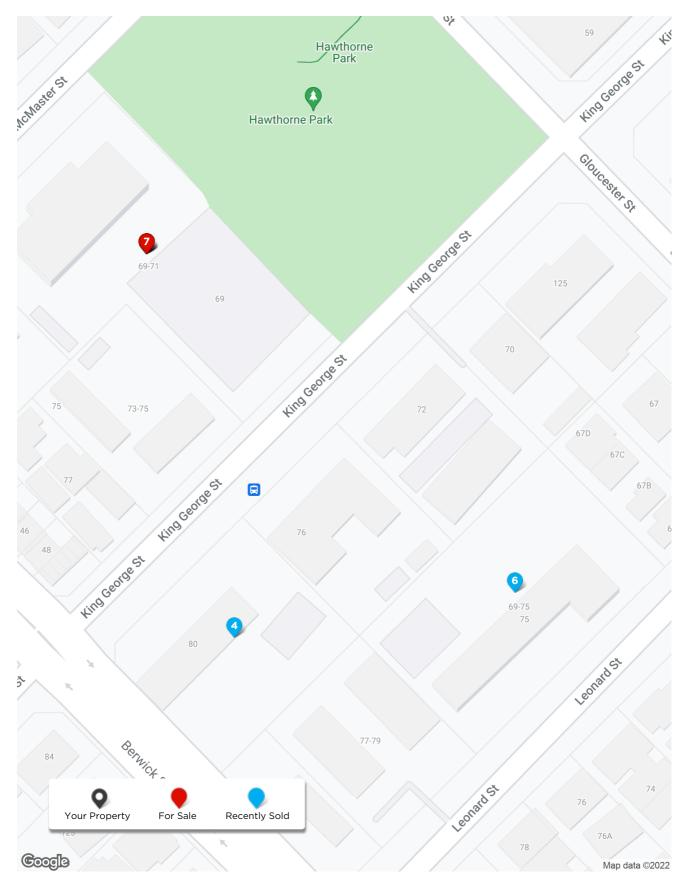
29 Sep, 2011 - Sold for \$258,000

26 Aug, 2003 - Sold for \$135,000

19 Jun, 2001 - Sold for \$80,000

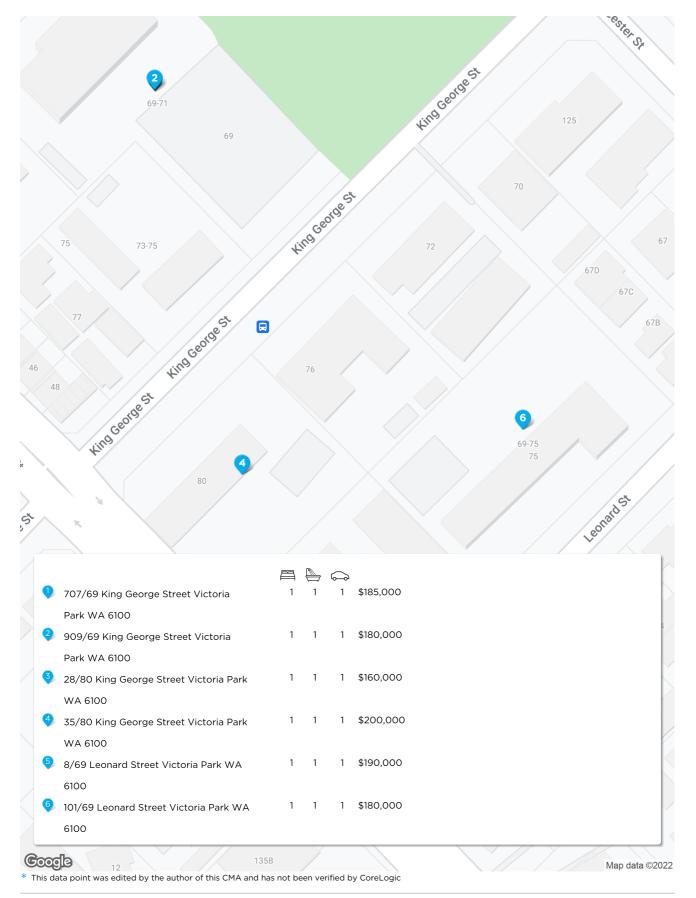


Comparables Map: Sales & Listings





Comparables Map: Sales



[©] Copyright 2022 RP Data Pty Ltd trading as CoreLogic Asia Pacific (CoreLogic). All rights reserved.



Comparable Sales

1 707/69 King George Street Victoria Park WA 6100

Sold Price \$185,000



 ☐ 1
 ☐ 1
 ☐ 53m²
 ☐ 53m²

 Year Built
 1970
 DOM
 198

 Sold Date
 01-Oct-21
 Distance

 First Listing
 Suit Buyers in High \$100,000's

Last Listing Suit Buyers Over \$179,000

2 909/69 King George Street Victoria Park WA 6100

Sold Price \$180,000



 ☐ 1
 ☐ 1
 ☐ 53m²
 ☐ 41m²

 Year Built
 1970
 DOM
 160

 Sold Date
 17-Sep-21
 Distance

 First Listing
 Offers from \$235,000

Last Listing UNDER CONTRACT

🤨 28/80 King George Street Victoria Park WA 6100

Sold Price \$160,000



 ☐ 1 ☐ 1 ☐ 47m²
 ☐ 48m²

 Year Built 1970
 DOM 6

 Sold Date 12-Sep-21
 Distance 0.12km

 First Listing \$170,000

4 35/80 King George Street Victoria Park WA 6100

Sold Price \$200,000



 ☐ 1
 ☐ 1
 ☐ 47m²
 ☐ 48m²

 Year Built
 1970
 DOM
 48

 Sold Date
 21-Jul-21
 Distance
 0.12km

 First Listing
 \$195,000

Last Listing From \$195,000

Last Listing \$170,000

5 8/69 Leonard Street Victoria Park WA 6100

Sold Price \$190,000



 ☐ 1
 ☐ 1
 ☐ 40m²
 ☐ 40m²

 Year Built
 1970
 DOM
 14

 Sold Date
 16-Nov-21
 Distance
 0.15km

 First Listing
 \$220,000

Last Listing From \$199,000

DOM = Days on market
 RS = Recent sale
 UN = Undisclosed Sale
 * This data point was edited by the author of this CMA and has not been verified by CoreLogic



Comparable Sales

101/69 Leonard Street Victoria Park WA 6100

Sold Price \$180,000



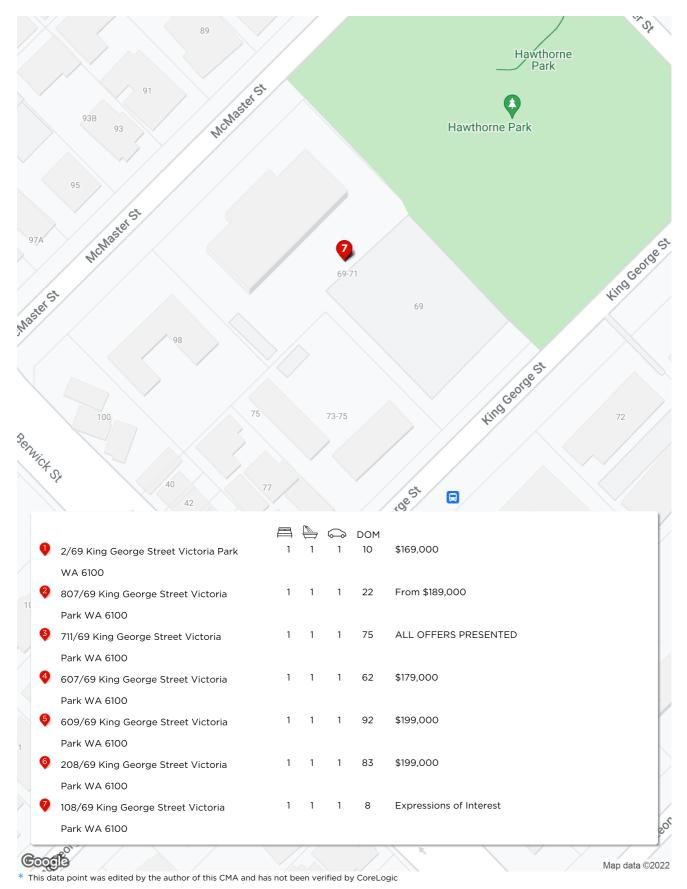
□ 1 □ 1 □ 41m² Year Built 1970 Sold Date 23-Dec-21

First Listing Fr \$180,000

Last Listing UNDER OFFER



Comparables Map: Listings



[©] Copyright 2022 RP Data Pty Ltd trading as CoreLogic Asia Pacific (CoreLogic). All rights reserved.



Comparable Listings

10 2/69 King George Street Victoria Park WA 6100



☐ 1 ☐ 1 ☐ 1 ☐ 45m² ☐ 44m²

Year Built 1970 DOM 10 days

Listing Date 11-Aug-21 Distance
Listing Price \$169,000

2 807/69 King George Street Victoria Park WA 6100



3 711/69 King George Street Victoria Park WA 6100



Year Built 1970 DOM 75 days
Listing Date 27-Nov-21 Distance Listing Price ALL OFFERS PRESENTED

4 607/69 King George Street Victoria Park WA 6100



☐ 1 ☐ 1 ☐ 1 ☐ 53m² ☐ 53m²

Year Built 1970 DOM 62 days

Listing Date 10-Dec-21 Distance
Listing Price \$179,000

5 609/69 King George Street Victoria Park WA 6100



 ☐ 1
 ☐ 1
 ☐ 53m²
 ☐ 51m²

 Year Built
 1970
 DOM
 92 days

 Listing Date
 10-Nov-21
 Distance

 Listing Price
 \$199,000

DOM = Days on market * This data point was edited by the author of this CMA and has not been verified by CoreLogic

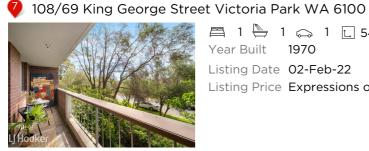


Comparable Listings

6 208/69 King George Street Victoria Park WA 6100



Year Built 1970 DOM 83 days Listing Date 19-Nov-21 Distance Listing Price \$199,000

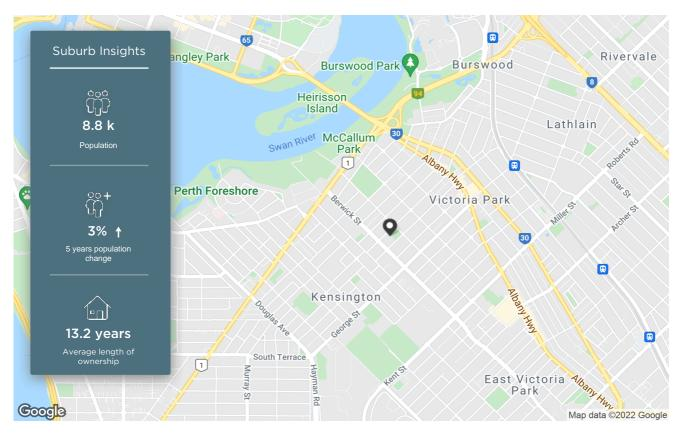


 \blacksquare 1 \blacksquare 1 \square 54m² \square 41m² Year Built 1970 DOM 8 days Listing Date 02-Feb-22 Distance Listing Price Expressions of Interest



Victoria Park

Demographic

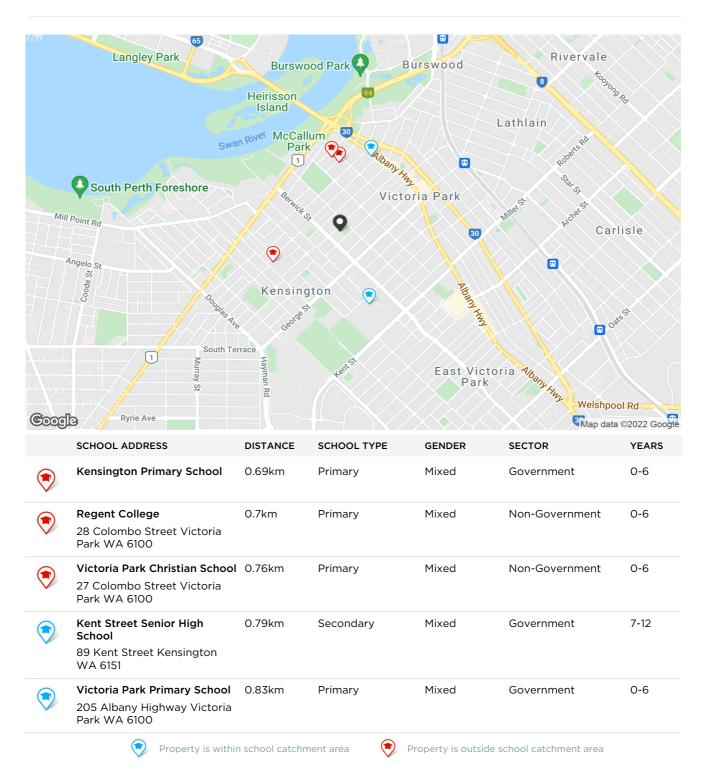


The size of Victoria Park is approximately 2.6 square kilometres. It has 6 parks covering nearly 10.4% of total area. The population of Victoria Park in 2011 was 8,539 people. By 2016 the population was 8,779 showing a population growth of 2.8% in the area during that time. The predominant age group in Victoria Park is 20-29 years. Households in Victoria Park are primarily childless couples and are likely to be repaying \$1800 - \$2399 per month on mortgage repayments. In general, people in Victoria Park work in a professional occupation. In 2011, 44% of the homes in Victoria Park were owner-occupied compared with 43.8% in 2016. Currently the median sales price of houses in the area is \$695,000.

HOUSEHOLD STRUCTURE		HOUSEHOLD OCCUPANCY		HOUSEHOLD INCOME		AGE	
TYPE	%	TYPE	%	TYPE	%	TYPE	%
Childless Couples	50.5	Owns Outright	18.6	0-15.6K	5.5	0-9	10.0
Couples with Children	34.2	Purchaser	25.2	15.6-33.8K	12.2	10-19	6.0
Single Parents	10.4	Renting	53.0	33.8-52K	11.1	20-29	24.8
Other	5.0	Other	0.6	52-78K	15.5	30-39	23.5
		Not Stated	2.6	78-130K	23.9	40-49	11.8
				130-182K	10.4	50-59	10.3
				182K+	12.4	60-69	8.3
						70-79	3.5
						80-89	1.7
						90-99	0.2



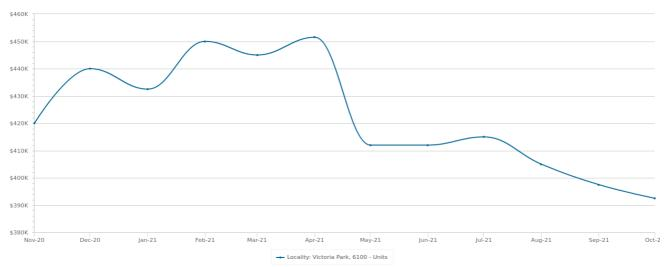
Local Schools





Recent Market Trends

Median Sale Price - 12 months (Flats)

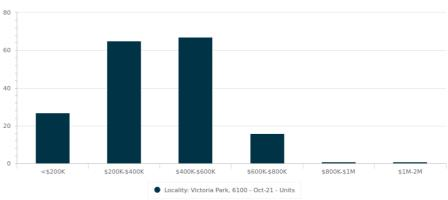


Statistics are calculated over a rolling 12 month period

PERIOD	PROPERTIES SOLD	MEDIAN PRICE	GROWTH	DAYS ON MARKET	LISTINGS	ASKING RENT
Oct 2021	14	\$392,500	- 1.3% ▼	27	82	\$360
Sep 2021	19	\$397,500	-1.9% ▼	27	74	\$350
Aug 2021	19	\$405,000	-2.4% ▼	27	67	\$350
Jul 2021	13	\$415,000	0.7% 🔺	27	58	\$350
Jun 2021	7	\$412,000	0.0%	28	52	\$350
May 2021	18	\$412,000	-8.7% ▼	30	57	\$345
Apr 2021	12	\$451,500	1.5% 🔺	35	56	\$330
Mar 2021	13	\$445,000	-1.1% ▼	41	55	\$330
Feb 2021	11	\$450,000	4.0% •	43	48	\$320
Jan 2021	19	\$432,500	-1.7% ▼	43	60	\$320
Dec 2020	22	\$440,000	4.8% •	43	59	\$310
Nov 2020	10	\$420,000	-4.0% ▼	43	62	\$300

Sales by Price - 12 months (Flats)

PRICE	NUMBER
<\$200K	27
\$200K-\$400K	65
\$400K-\$600K	67
\$600K-\$800K	16
\$800K-\$1M	1
\$1M-\$2M	1
>2M	0



Statistics are calculated over a rolling 12 month period



Long Term Market Trends

Median Sale Price - 20 years (Flats)



Statistics are calculated over a rolling 12 month period

PERIOD	PROPERTIES SOLD	MEDIAN PRICE	GROWTH	DAYS ON MARKET	LISTINGS	ASKING RENT
2021	177	\$392,500	-10.3% ▼	27	251	\$370
2020	168	\$437,500	12.2% 🔺	44	223	\$310
2019	85	\$390,000	- 7.8% ▼	56	168	\$300
2018	102	\$423,000	-5.2% ▼	49	147	\$300
2017	95	\$446,000	- 3.3% ▼	79	188	\$300
2016	114	\$461,000	7.2% 🔺	48	232	\$320
2015	100	\$430,000	-10.9% ▼	49	218	\$350
2014	170	\$482,500	21.7% 🔺	18	185	\$370
2013	178	\$396,500	- 2.5% ▼	21	189	\$390
2012	150	\$406,500	4.9% 🔺	38	146	\$372
2011	118	\$387,500	- 1.9% ▼	44	153	\$340
2010	136	\$395,000	6.8% ▲	10	129	\$310
2009	222	\$370,000	7.2% 🔺	36	131	\$300
2008	155	\$345,000	3.6% 🔺	28	165	\$300
2007	201	\$333,000	31.4% 🔺	43	153	\$250
2006	324	\$253,500	12.9% 🔺	11	126	\$190
2005	230	\$224,500	19.4% 🔺	32	130	\$170
2004	183	\$188,000	5.9% 🔺	36	124	-
2003	247	\$177,500	28.2% 🔺	12	97	-
2002	249	\$138,500	2.6% 🔺	29	131	\$150



Summary

308/69 King George Street Victoria Park WA 6100









Appraisal price range

Notes from your agent



Disclaimer

Based on information provided by and with the permission of the Western Australian Land Information Au thority (2021) trading as Landgate.

The Appraisal Amount contained in the report may have been manually provided by the Agent; or may be based on an automated valuation model estimate provided by CoreLogic ('AVM Estimated Value'). AVM Estimated Values are current at the date of the publication only. It is computer generated and is not a professional appraisal of the subject property and should not be relied upon in lieu of appropriate professional advice. The accuracy of the methodology used to develop the AVM Estimated Value, the existence of the subject property, and the accuracy of the AVM Estimated Value and all rule sets provided are estimates based on available data and are not guaranteed or warranted. CoreLogic excludes all liability for any loss or damage arising in connection with the Appraisal Amount and/or AVM Estimated Value.

Product Data licensed by CoreLogic under a Creative Commons Attribution licence. For details regarding licence, data source, copyright and disclaimers, see

www.corelogic.com.au/aboutus/thirdpartyrestrictions.html

All information relating to Schools provided by CoreLogic is as a courtesy only. CoreLogic does not make any representations regarding the accuracy or completeness of the data. You should contact the School directly to verify this information.

Whilst all reasonable effort is made to ensure the information in this publication is current, CoreLogic does not warrant the accuracy or completeness of the data and information contained in this publication and to the full extent not prohibited by law excludes all for any loss or damage arising in connection with the data and information contained in this publication.