## **Comparative Market Analysis**





### 16/22 Abbott Street Sandringham VIC 3191

Prepared on 25th June 2021

**Buxton Sandringham** 

11 Bay Road Sandringham 3191

w: 9598 8222



# **Your Property**

## 16/22 Abbott Street Sandringham VIC 3191







## **Your Property History**

2 May, 2021 - Listed for rent at \$360 / week

**5 Mar, 2019** - Listed for rent at \$360 / week

**5 Feb, 2018** - Listed for rent at \$355 / week

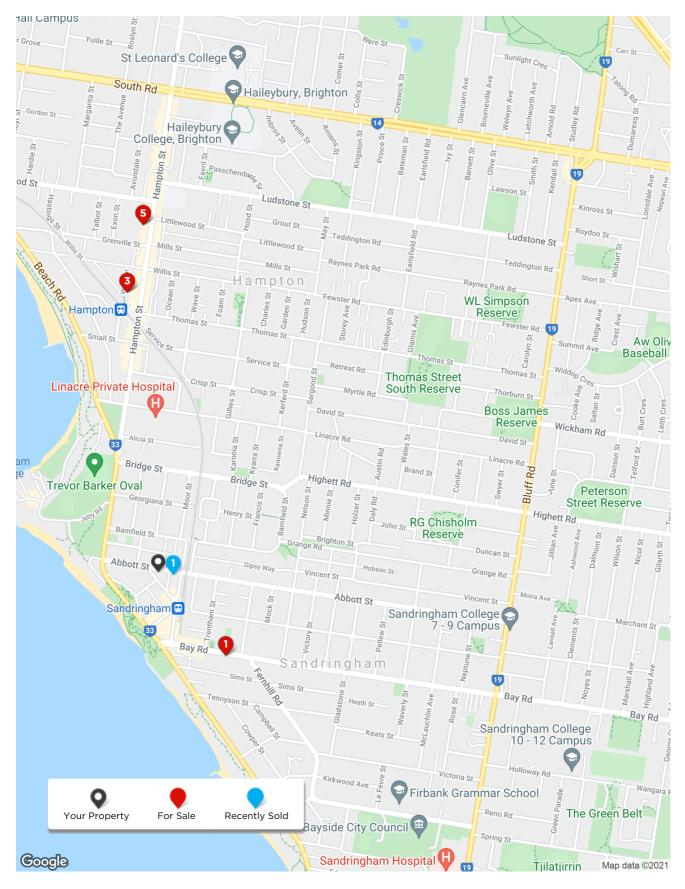
**12 Jan, 2017** - Listed for rent at \$350 / week

**27 Nov, 2015** - Listed for rent at \$350 / week

23 Mar, 2011 - Listed for rent at \$330 / week

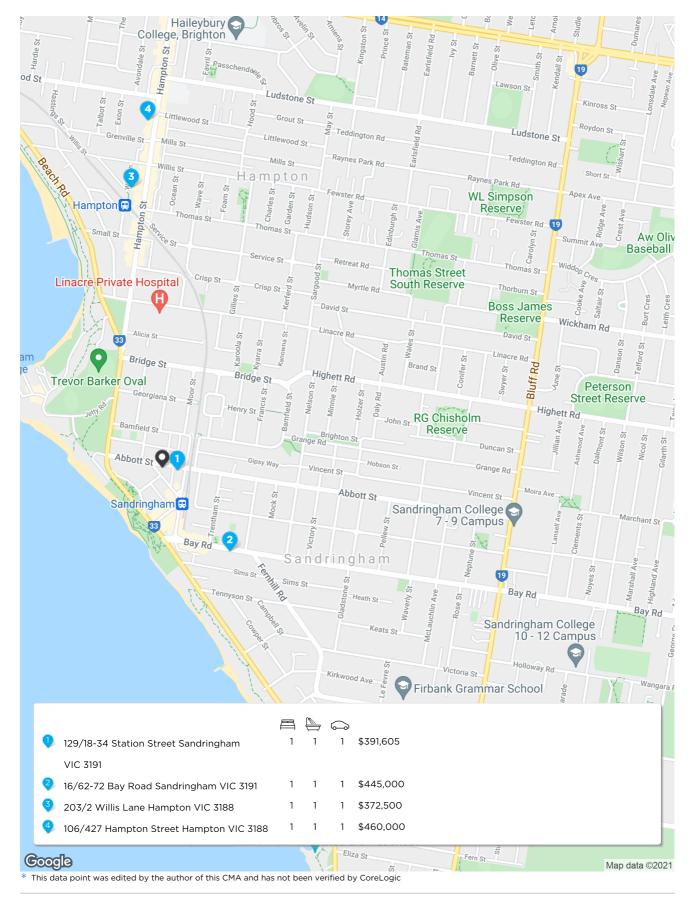


# Comparables Map: Sales & Listings





# **Comparables Map: Sales**





## **Comparable Sales**

🕛 129/18-34 Station Street Sandringham VIC 3191

**Sold Price** 

\$391,605



 □ 1
 □ 1
 □ 2,110m²
 □ 37.5m²

 Year Built
 2012
 DOM
 38

 Sold Date
 26-Mar-21
 Distance
 0.07km

First Listing \$380,000 -\$418,000

Last Listing \$380,000 -\$418,000

#### Notes from your agent

Newer product but inferior orientation/outlook onto internal courtyard. Building problematic re cladding/defects. Same configuration

Last Listing -

Last Listing -

16/62-72 Bay Road Sandringham VIC 3191

**Sold Price** 

\$445,000



 □ 1 □ 1,486m²
 □ 42m²

 Year Built 2010
 DOM 

 Sold Date 22-Jan-21
 Distance 0.49km

 First Listing 

#### Notes from your agent

Not as modern developmement aesthetically but younger build by 5 years. Similar size and confirguration.

3 203/2 Willis Lane Hampton VIC 3188

Sold Price

\$372,500



□ 1□ 1□ 903m²□ 52m²Year Built2012DOM -Sold Date20-Jan-21Distance1.26kmFirst Listing -

#### Notes from your agent

Newer product, similar type development but built 2012. Similar close to train & shops precinct. Same configuration 1/1/1. Similar internal/ext size

4 106/427 Hampton Street Hampton VIC 3188

**Sold Price** 

\$460,000



 ☐ 1
 ☐ 1
 ☐ 1,888m²
 ☐ 50.5m²

 Year Built
 2016
 DOM
 49

 Sold Date
 02-Mar-21
 Distance
 1.56km

First Listing Contact Agent

Last Listing Under Offer

#### Notes from your agent

Newer product built 2016, similar internal size. Same configuration. Similar close location to shops & train

**UN** = Undisclosed Sale

DOM = Days on market RS = Recent sale

\* This data point was edited by the author of this CMA and has not been verified by CoreLogic

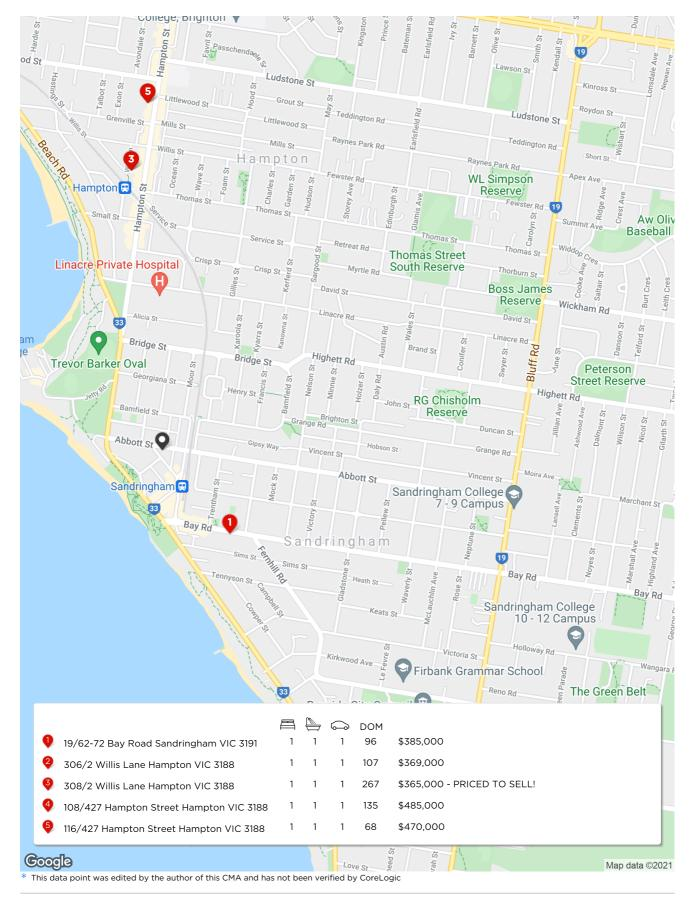


# **Comparable Sales**

precinct.



# **Comparables Map: Listings**





#### Disclaimer

The State of Victoria owns the copyright in the Property Sales Data and reproduction of that data in any way without the consent of the State of Victoria will constitute a breach of the Copyright Act 1968 (Cth). The State of Victoria does not warrant the accuracy or completeness of the Property Sales Data and any person using or relying upon such information does so on the basis that the State of Victoria accepts no responsibility or liability whatsoever for any errors, faults, defects or omissions in the information supplied.

The Appraisal Amount contained in the report may have been manually provided by the Agent; or may be based on an automated valuation model estimate provided by CoreLogic ('AVM Estimated Value'). AVM Estimated Values are current at the date of the publication only. It is computer generated and is not a professional appraisal of the subject property and should not be relied upon in lieu of appropriate professional advice. The accuracy of the methodology used to develop the AVM Estimated Value, the existence of the subject property, and the accuracy of the AVM Estimated Value and all rule sets provided are estimates based on available data and are not guaranteed or warranted. CoreLogic excludes all liability for any loss or damage arising in connection with the Appraisal Amount and/or AVM Estimated Value.

Whilst all reasonable effort is made to ensure the information in this publication is current, CoreLogic does not warrant the accuracy or completeness of the data and information contained in this publication and to the full extent not prohibited by law excludes all for any loss or damage arising in connection with the data and information contained in this publication.