
Property Profile Report

10 Amelia Avenue Ingle Farm SA 5098

Prepared on 05 July 2022







10 Amelia Avenue Ingle Farm SA 5098



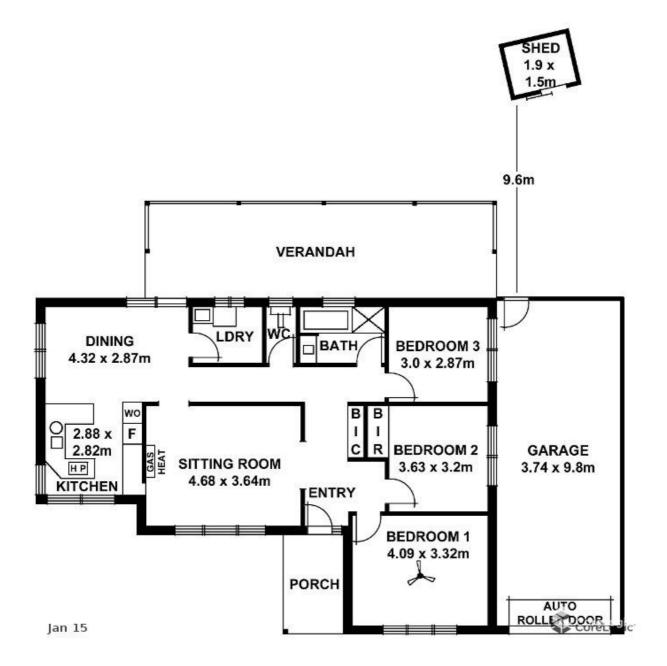
Property Details

Lot/Plan	LOT 378 D9534	Property Type	House
Year Built	1973	Council Area	Salisbury
Zone	R, Residential	Land Use Primary	House





10 Amelia Avenue Ingle Farm SA 5098



CoreLogic Property Profile Report



10 Amelia Avenue Ingle Farm SA 5098

Estimated Value

Estimated Value:	Estimated Value Range:	Estimated Value Confidence:	
\$460,000	\$409,000 - \$510,000	Low	High

Estimated Value as at 27 June 2022. An automated valuation model estimate (Estimated Value) is a statistically derived estimate of the value of the subject property. An Estimated Value must not be relied upon as a professional valuation or an accurate representation of the market value of the subject property as determined by a valuer. For further information about confidence levels, please refer to the end of this document.

Property Activity Summary

Date	Activity	Value	Details
30 Jun 2020	For Rent	\$350 / week	Campaign period: 30/06/2020 - 13/07/2020, Listed by: Mark Totani, Open House Real Estate Group, Days on market: 14
30 Mar 2015	For Rent	\$340 / week	Campaign period: 30/03/2015 - 23/04/2015, Listed by: Wendy Fraser, Professionals - Modbury (Rla 68690), Days on market: 25
20 Mar 2015	Sold	\$262,000	Sale Method: Private Treaty, Sale Advised by: Government
13 Jan 2015	For Sale	Not Disclosed	Campaign period: 13/01/2015 - 31/01/2015, Listing Type: Auction, Listed by: Henry Gower, Fox Real Estate, Days on market: 67
26 Oct 2005	Sold	\$215,000	Sale Method: Unknown, Sale Advised by: Government
26 Aug 2005	For Sale	Low \$200,000s	Campaign period: 26/08/2005 - 10/09/2005, Listing Type: Normal Sale, Listed by: Michelle Kay-Rowle, Professionals Modbury, Days on market: 62
30 Nov 2001	Sold	\$114,000	Sale Method: Unknown, Sale Advised by: Government
06 Oct 2001	For Sale	NEG LOW \$100,000'S RANGE	Campaign period: 06/10/2001 - 13/10/2001, Listing Type: Normal Sale, Listed by: Rita Waldron, Ray White Real Estate, Days on market: 56
19 Jan 1993	Sold	\$87,000	Sale Method: Unknown, Sale Advised by: Government

10 Amelia Avenue Ingle Farm SA 5098

CoreLogic Property Profile Report



Recently Sold Properties



Q 0.1km from property

11 Rodney Avenue Ingle Farm SA 5098



2 Sloan Road Ingle Farm SA 5098

\$500,000

27/06/2022

1

2

3

Sale Price

Sale Date

h늬

116m²

Days on Market 21

Sale Method

626m²

Sold After

Auction



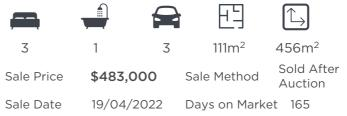
0.3km from property



0.3km from property



2 Celtic Street Ingle Farm SA 5098



0.3km from property

Agent Advised

10 Amelia Avenue Ingle Farm SA 5098

CoreLogic Property Profile Report



Properties For Sale



♀ 1.1km from property

4 Waters Place Para Vista SA 5093





♀ 1.5km from property

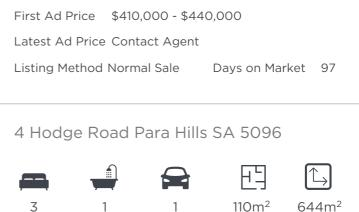


1 Murrell Road Para Hills SA 5096

1



1.7km from property



2

129m²

609m²

SmithPartners

3 1

3

First Ad Price \$489,000 - \$525,000

Latest Ad Price \$489,000 - \$525,000

Listing Method Normal Sale Days on Market 39

1.7km from property

10 Amelia Avenue Ingle Farm SA 5098

CoreLogic Property Profile Report

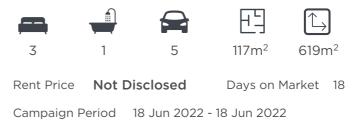


Properties For Rent



0.6km from property







0.7km from property

26 Grenada Avenue Ingle Farm SA 5098 3 1 2 97m² $60m^2$ Rent Price \$450/Week Days on Market 12 Campaign Period 24 Jun 2022 - 24 Jun



0.8km from property





6 Kalina Avenue Para Vista SA 5093



♀ 0.8km from property

10 Amelia Avenue Ingle Farm SA 5098

CoreLogic Property Profile Report



Local School Details

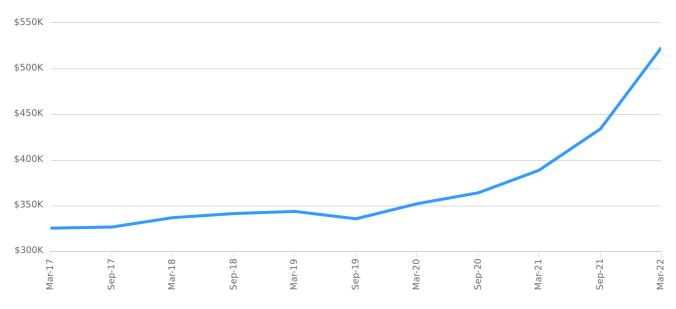
	School Address	Distance	School Type	Gender	Sector	Enrolments
	Valley View Secondary School 240 Wright Road Para Vista SA 5093	1.3km	Secondary	Mixed	Government	281
	North Ingle School 7 Rothwell Avenue Ingle Farm SA 5098	0.8km	Primary	Mixed	Government	152
	Ingle Farm Primary School 2 Belalie Road Ingle Farm SA 5098	0.8km	Primary	Mixed	Government	429
	Ingle Farm East Primary School 6-24 Halidon Street Ingle Farm SA 5098	1.1km	Primary	Mixed	Government	186
	Para Hills School P-7 LOT 1205 Frances Avenue Para Hills SA 5096	1.3km	Primary	Mixed	Government	263
Prop	erty within school catchment	perty outside	school catchment (go	overnment)/no d	catchment applies (I	non-government)



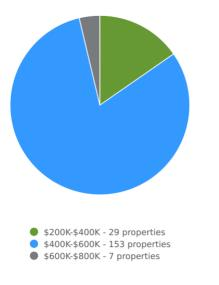
Ingle Farm Insights - Houses

Year Ending	Properties Sold	Median Value	Change in Median Value (12 months)
Mar 2022	190	\$522,462	▲ 34.43%
Mar 2021	135	\$388,638	▲ 10.42%
Mar 2020	169	\$351,947	▲ 2.43%
Mar 2019	143	\$343,574	▲ 2.03%
Mar 2018	152	\$336,707	▲ 3.52%
Mar 2017	140	\$325,239	▲ 2.07%

Median Value (monthly)



Property Sales by Price (Past 12 months)



Median Days on Market



Median Vendor Discount



Statistics are calculated over a rolling 12 month period

10 Amelia Avenue Ingle Farm SA 5098

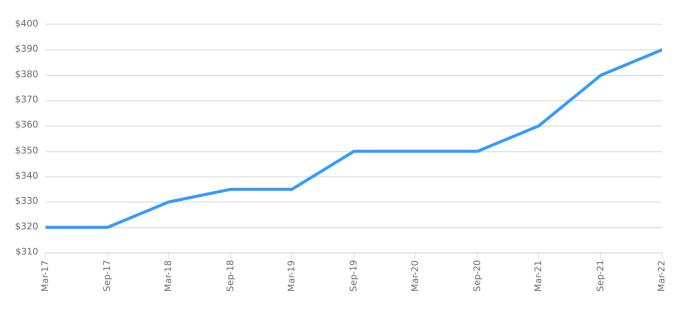
CoreLogic Property Profile Report



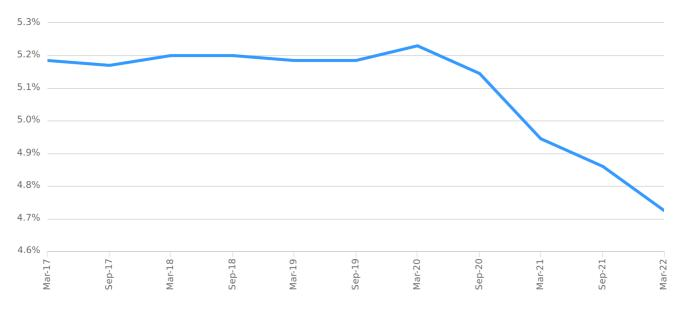
Ingle Farm Insights - Houses

Median Weekly Asking Rent Indicative Gross Rental Yield 2022 2021 2023 2022 2024 2022 2025 2021 \$\$390 \$360

Median Asking Rent (12 months)



Indicative Gross Rental Yield (12 months)



10 Amelia Avenue Ingle Farm SA 5098

CoreLogic Property Profile Report



Disclaimers

Copyright

This publication reproduces materials and content owned or licenced by RP Data Pty Ltd trading as CoreLogic Asia Pacific (CoreLogic) and may include data, statistics, estimates, indices, photographs, maps, tools, calculators (including their outputs), commentary, reports and other information (CoreLogic Data).

Standard Disclaimer

The CoreLogic Data provided in this publication is of a general nature and should not be construed as specific advice or relied upon in lieu of appropriate professional advice.

While CoreLogic uses commercially reasonable efforts to ensure the CoreLogic Data is current, CoreLogic does not warrant the accuracy, currency or completeness of the CoreLogic Data and to the full extent permitted by law excludes all loss or damage howsoever arising (including through negligence) in connection with the CoreLogic Data.

This publication contains data and statistics provided by the Australian Bureau of Statistics, available at http://www.abs.gov.au/ and reproduced under Creative Commons Attribution 2.5 http://creativecommons.org/licenses/by/2.5/au/legalcode.

Mapping Data

Any map that is produced is not intended or designed to replace the certificate of title or land survey information. If you need a certificate of title or land survey information for any purpose then you can order these separately from CoreLogic or the relevant government body.

Development Approval Data

Any data or information containing development approval information (**Development Approval Data**) has been obtained from a variety of third party sources. The Development Approval Data: (a) is only available for about 60% of total building consents in Australia due to limitations with the collection of this data; (b) relies on the accuracy of the description against the Development Approval Data provided to CoreLogic by third parties; (c) may differ from the actual construction cost (where it contains an estimated construction cost) and (d) any errors in entry of property details may lead to incorrect Development Approval Data being provided and the recipient should always check the appropriateness of the information contained in the development approval report against the actual property or surrounding properties (including physical attributes of such property).

State and Territory Data

© 2022 Copyright in this information belongs to the South Australian Government and the South Australian Government does not accept any responsibility for the accuracy or completeness of the information or its suitability for purpose.

Schools Data

Product Data licenced by CoreLogic under a Creative Commons Attribution licence. For details regarding licence, data source, copyright and disclaimers, see www.corelogic.com.au/aboutus/thirdpartyrestrictions.html All information relating to Schools provided by CoreLogic is as a courtesy only. CoreLogic does not make any representations regarding the accuracy or completeness of the data. You should contact the School directly to verify this information.

Estimated Value

An Estimated Value is generated (i) by a computer driven mathematical model in reliance on available data; (ii) without the physical inspection of the subject property; (iii) without taking into account any market conditions (including building, planning, or economic), and/or (iv) without identifying observable features or risks (including adverse environmental issues, state of repair, improvements, renovations, aesthetics, views or aspect) which may, together or separately, affect the value.

An Estimated Value is current only at the date of publication or supply. CoreLogic expressly excludes any warranties and representations that an Estimated Value is an accurate representation as to the market value of the subject property.

How to read the Estimated Value

The Confidence is based on a statistical calculation as to the probability of the Estimated Value being accurate compared to market value. An Estimated Value with a 'High' confidence is considered more reliable than an Estimated Value with a 'Medium' or 'Low' confidence. The Confidence is a reflection of the amount of data we have on the property and similar properties in the surrounding areas. Generally, the more data we have for the local real estate market and subject property, the higher the Confidence' level will be. Confidence should be considered alongside the Estimated Value.

Confidence is displayed as a colour coded range with red representing low confidence, through to amber which represents medium confidence to green for higher confidence.

Low	Medium	High

If you have any questions or concerns about the information in this report, please contact our customer care team.

Within Australia:	1300 734 318
Email Us:	customercare@corelogic.com.au

10 Amelia Avenue Ingle Farm SA 5098

CoreLogic Property Profile Report